# Declaration of Posting for a Draft Environmental Impact Report

	Date:	August 7, 2019
	Case No.:	2018-007883ENV
	Project Title:	Northwest of Ocean and Lee avenues/Balboa Reservoir Project
	Zoning:	P (Public)
		40-X and 65-A Height and Bulk District
	Block/Lot:	Block 3180/Lot 190
	Lot Size:	17.6 acres
	Project Sponsor	Reservoir Community Partners LLC c/o Joe Kirchofer
		AvalonBay Communities LLC
		415.284.9082, Joe_Kirchofer@avalonbay.com
	Lead Agency:	San Francisco Planning Department
	Staff Contact:	Jeanie Poling – (415) 575-9072
		CPC.BalboaReservoir@sfgov.org
I,	Susan Yogi	, do hereby declare as follows:
1.	OnAugust 7, 2	
1.	9	al document for the above project. The public notice forms were furnished to me
		partment, and posting was accomplished according to the instructions provided
	by the Planning Dep	
_	,	
2.		claration is a site map indicating precise locations of the postings and
	photographs of each	n notice showing the duly posted public notices at the project site.
3.	After posting the aforementioned notices, I (or an alternate ESA staff member) personally inspected the posted notice on <u>August 21, 2019</u> , September 7, 2019, (specify date within one week of the initial posting) and on <u>September 19, 2019</u> (specify date within one week of the end of the notice period) and determined that the required notice was posted at these times, which were within the requisite posting period between <u>August 7, 2019</u> and <u>September 23, 2019</u> .	
		of perjury under the laws of the State of California that the foregoing is true and y <u>September 23, 2019</u> at San Francisco, California.
		aquanyogi
		Signature
		Susan Yogi
		Name (Printed or Typed)
		Environmental Consultant
		Relationship to Project Sponsor
		(e.g., owner, attorney, architect, etc.)


www.sfplanning.org



#### NOA/Notice of Public Hearing Posting Photos Case No. 2018-007883ENV: Balboa Reservoir Project SEIR



1 – Unity Plaza



2 – Lee Avenue



1 – Unity Plaza



2 – Lee Avenue



3 – Lee Avenue



4 – Lee and Ocean (NW corner)



3 – Lee Avenue



4 - Lee and Ocean (NW corner)



5 - Ocean and Brighton




6 -Ocean/Plymouth @ Pedestrian ROW




5 - Ocean and Brighton



6 -Ocean/Plymouth @ Pedestrian ROW



7 - Pedestrian ROW



8 -Pedestrian ROW




7 - Pedestrian ROW



8 -Pedestrian ROW




9 – Ocean Avenue




10 – San Ramon Way



9 – Ocean Avenue




10 – San Ramon Way



11 – Plymouth Avenue



12 – East Basin/Lee Ave




11 – Plymouth Avenue



12 – East Basin/Lee Ave



13 - East Basin/Lee Ave



14 - East Basin/Lee Ave




13 - East Basin/Lee Ave



14 – East Basin/Lee Ave

NOA/Notice of Public Hearing Posting Photos Case No. 2018-007883ENV: Balboa Reservoir Project SEIR



15 - East Basin/Lee Ave



16 -Lee Ave/North Access Road



15 – East Basin/Lee Ave



16 - Lee Ave/North Access Road



17 – West Basin/Parking Lot



18 -West Basin/Parking Lot



17 – West Basin/Parking Lot



18 – West Basin/Parking Lot



19 - West Basin/Parking Lot




20 -West Basin/Parking Lot




19 – West Basin/Parking Lot



20 - West Basin/Parking Lot



21 – Crosswalk @ Frida Kahlo Way



22 – Crosswalk @ Frida Kahlo Way



21 – Crosswalk @ Frida Kahlo Way



20 – Crosswalk @ Frida Kahlo Way